


# Westchester County Aerial Photos: 1925 and 1995




This image, taken in 1925, shows part of the Croton waterfront in the upper left hand corner.



Croton River

Photo of Croton waterfront taken in 1995.



Waterfront at Hastings-on-Hudson in 1925.

Route 9




Hastings-on-Hudson waterfront in 1995.

Route 9



Hastingson-Hudson, 1925. Ravensdale

Road cuts across the image; this is before the Saw Mill Parkway was built. New roads can be seen as bright white.



#### Hastingson-Hudson, 1995

Ravensdale Road intersecting with the Saw Mill Parkway



Irvington, 1925


Irvington Reservoir



Saw Mill River Parkway


Irvington, 1995

Irvington Reservoir



### Ossining, 1925

Use the small lakes in the upper left hand corner as reference.



Ossining, 1995




Roads for future subdivisions are visible in lower right hand side of photo. You can also use the lakes to match up the two images.





(although the images do not match up exactly, you can see the contour outline of the trees in the second image, along with the development that is circled)



Interstate 287/87



